
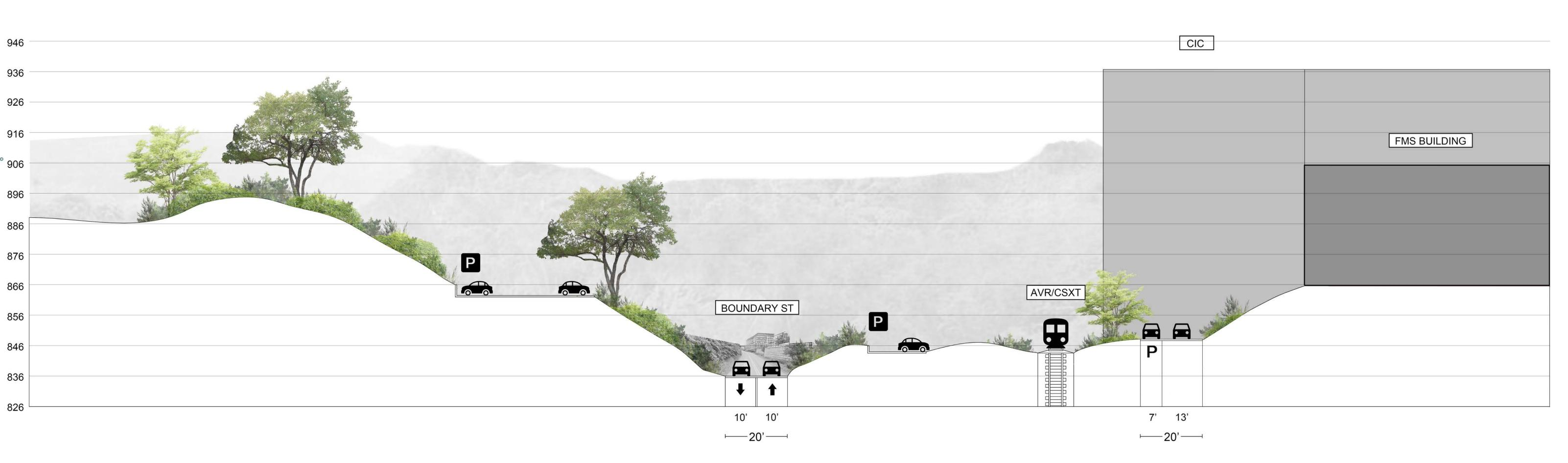
# Locator Map The red lines indicate section locations.

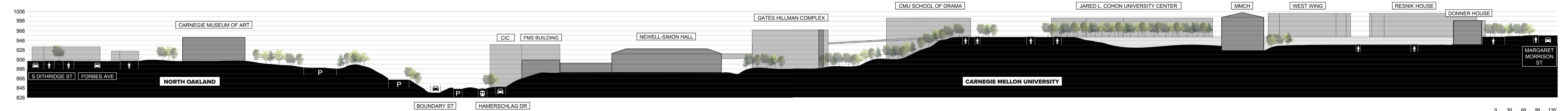


# Section B - Detail This section cuts through South Neville Street near CMU's facilities building.

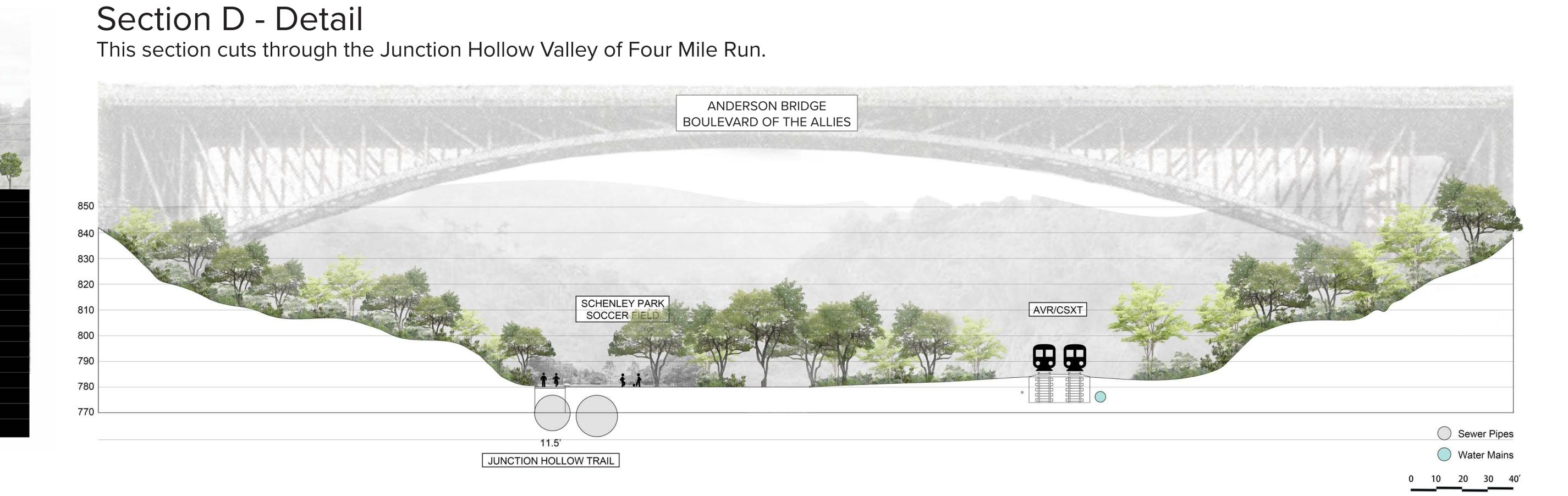


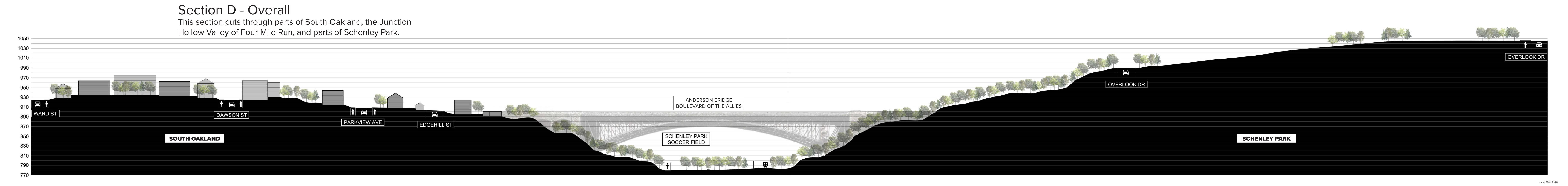
# Section B - Overall

This section cuts through the Carnegie Museum and Library, South Neville Street, and Carnegie Mellon University.



0 30 60 90 120′






ANDERSON PLAYGROUND

# Locator Map

The red lines indicate section locations.

### Section E

This section cuts through Beeler Street, one of the historic tributary valleys of Four Mile Run.



### Section H

This section cuts through parts of Schenley Park, Saline Street, and Greenfield.

### Section F

This section cuts through Forbes Avenue, one of the historic tributary valleys of Four Mile Run.



### Section G

This section cuts through Bartlett Street, one of the historic tributary valleys of Four Mile Run.



